

Signalized Corner Location 278' Frontage On US 31 **Located Off Lakeville Exit N-4/239**

1.91 +/- Acres Land:

427' (On Pierce Road/SR 4); Frontage:

278' (On US 31 South)

Zoned: C-Commercial (In St. Joseph County)

Utilities: Electric & Gas; Well & Septic

Price Reduced: \$195,000 (\$275,000)

Details:

Price Reduced! Potential commercial development on approximately 1.91 +/- acres at a signalized corner location. The property has 427' frontage on Pierce Road (SR 4) and 278' on US 31 South, and is accessible via Lakeville exit N-4/239 at the newly realigned US 31. Zoned C-Commercial in the County which allows for a wide range of commercial uses. The site is served by well and septic. Opportunity for additional land acquisition on the north and east side of the site. Newton Park is located on the southwest adjacent corner of SR 4 and S. Michigan Street/US 31 from the subject property, and the park is a popular venue for baseball, softball and soccer with an average of 500 to 1,500 visitors per weekend from April through November. Near Potato Creek State Park with 165,000 visitors annually

VIEW PROPERTY ONLINE



P 574.271.4060 | F 574.271.4292 | CRESSY.COM 200 N. Church Street, Suite 200 | Mishawaka, IN 46544

Connect with us! in) [









Information furnished regarding property for sale, rental or financing is from sources deemed reliable. But no warranty or representation is made as to the accuracy thereof and same is submitted subject to errors, omissions, change of price, rental or other conditions, prior sale, leased, financing or withdrawal without notice. No liability of any kind is to be imposed on the broker herein. NAI Cressy is the Global Brokerage Division of Cressy Commercial Real Estate.

Blair Wozny **Broker** D 574.485.1517 bwozny@cressy.com

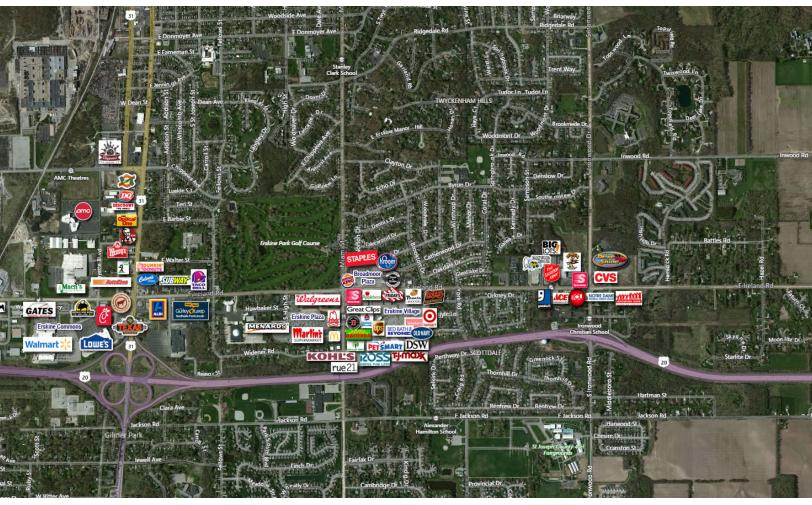
Noah Davey, CCIM Senior Broker, Principal D 574.485.1530 ndavey@cressy.com Christian Davey, CCIM/SIOR Senior Broker, Principal D 574.485.1534 cjdavey@cressy.com

> Jonah Davey **Broker** D 574.485.1519 jdavey@cressy.com

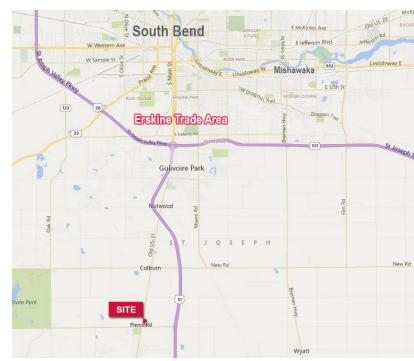
LOCATION OVERVIEW

LAND FOR SALE

US 31 and Pierce Road | Lakeville, IN 46514



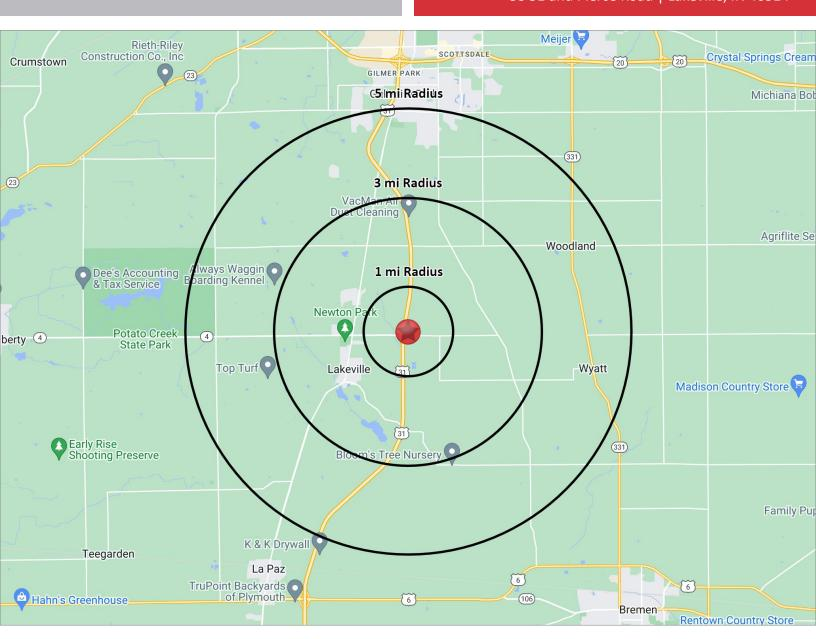
- The property is located at the signalized corner of Pierce Road (SR 4) and S. Michigan Street/
 Dixie Highway (old US 31 S), approximately
 6 miles from the Erskine Trade Area (an area that encompasses over 1,400,000 square feet of commercial, retail, service, and professional office, medical uses, and single family residential subdivisions).
- With the completion of the US 31 ByPass,
 Pierce Road has become the exit for Lakeville
 and Potato Creek State Park with all traffic
 driving by the subject property.



2023 DEMOGRAPHICS

LAND FOR SALE

US 31 and Pierce Road | Lakeville, IN 46514





POPULATION

1 MILE	227
3 MILE	2,873
5 MILE	8 699



NUMBER OF HOUSEHOLDS

1 MILE	91
3 MILE	1,211
5 MILE	3,593



AVERAGE HOUSEHOLD INCOME

1 MILE	\$112,977
3 MILE	\$100,762
5 MILE	\$116,283



1 MILE	\$347,842
3 MILE	\$275,620
5 MILE	\$235,753